



Note to the Teacher

Please read this before you duplicate the Student Workbook.



This Smart Skies[™] FlyBy Math[™] Student Workbook contains activities for one Air Traffic Control problem. In particular, the Workbook includes **worksheets for 6 different calculation methods** your students can use to solve the problem:

—Count feet and seconds

—Draw and stack blocks

--Plot points on two vertical lines

—Plot points on a grid

—Use the distance-rate-time formula

—Graph two linear equations

You will most likely want to assign only 1 or 2 of the calculation methods. So we recommend that you follow these steps before you duplicate the Workbook.



1. Select and Keep:

Choose the calculation method(s) you want your students to use.



2. Recycle the Rest:

Remove the calculation worksheets you do not wish to assign.



To find the calculation worksheets, look for the Calculations footers at the page bottoms.

Smart

Skies[™] FlyBy Math™

ATC #1 - Calculations - Blocks - Page 1 of 4

EG-2004-11-111-ARC



Other activity worksheets follow the Calculation pages. Be sure to remove the Calculation worksheets ONLY.

For more information about Smart Skies™ workbooks, please see the Smart Skies™ teacher materials available online at: https://www.nasa.gov/smartskies/flybymath





FlyBy Math

Math & Science for Air Traffic Control



Problem #3

- Aircraft are on merging routes
- Aircraft are traveling at the different speeds
- Aircraft start at the same distances from where the routes meet

STUDENT WORKBOOK

Investigator:	
mvootigator.	

READ THE PROBLEM





Begin Your Challenge: Will two planes, flying on merging jet routes, meet where the routes intersect?

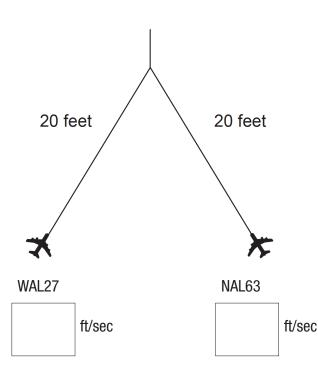
Flight WAL27

- WAL27 is 20 feet (6.1 meters) from where the routes come together.
- The WAL27 speed is ½ foot per second (0.15 meters/second).
- Write the speed of WAL27 in the box below its picture.
- 2 How far does WAL27 travel in 1 second?

feet

How far does WAL27 travel in 10 seconds?

feet



Flight NAL63

- NAL63 is 20 feet (6.1 meters) from where the routes come together.
- The NAL63 speed is ½ foot per second (0.10 meters/second).
- Write the speed of NAL63 in the box below its picture.
- 5 How far does NAL63 travel in 1 second?

feet

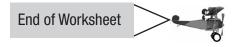
6 How far does NAL63 travel in 10 seconds?

To meet your Challenge, you will:

- Conduct an experiment.
- Do some math calculations.
- Analyze your results

Then, you will use your results to answer this question:

- Will the planes meet at the point where the routes intersect?
- If not, how many feet apart will the planes be when the first plane reaches the point where the routes intersect?





SET UP and DO THE EXPERIMENT





Begin Your Task: Experiment to see what happens when the first plane reaches the point where the routes meet.

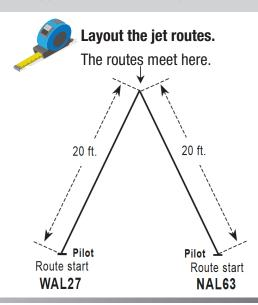
Flight WAL27

1 Begin at the point where the routes meet.

Use chalk or masking tape to mark off a line 20 feet long.

2 At the jet route start, make a mark.

Place a "Pilot" label next to the mark.



Flight NAL63

3 Begin at the point where the routes meet.

Mark off a line 20 feet long.

4 At the jet route start, make a mark.

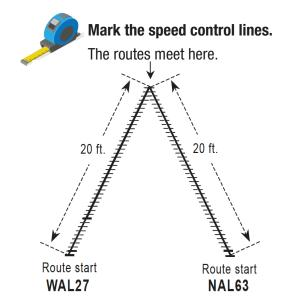
Place a "Pilot" label next to the mark.

-)}-

Flight WAL27

5 Begin at the start of the jet route.

Place a mark (or piece of tape) every ½ foot (6 inches) along the jet route all the way to the point where the routes meet.



Flight NAL63

6 Begin at the start of the jet route.

Place a mark (or piece of tape) every 1/3 foot (4 inches) along the jet route all the way to the point where the routes meet.

Investigator:	
miroongator.	

SET UP and DO THE EXPERIMENT



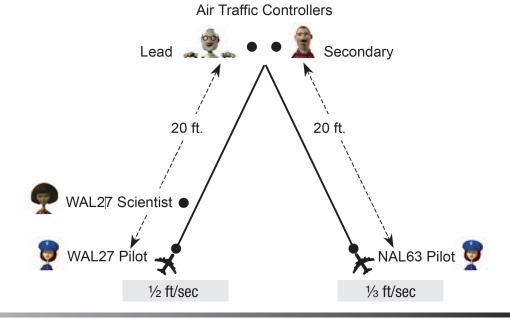


Record the starting conditions for the experiment.

7 Fill in this table with the starting conditions.

Flight Number	Speed (ft/sec)	Distance from the point where the routes meet (ft)
WAL27		
NAL63		

8 Circle your role on the route diagram on the right.







Do you think the planes will meet at the point where the routes come together?

Yes No	
--------	--

		_	
Whv	or	whv	not?

Smart
Chical

Investigator:	

SET UP and DO THE EXPERIMENT



 $\begin{array}{c}
11
\end{array}$

Circle your role and the steps below it. Then, do the experiment 3 times using the steps for your role.



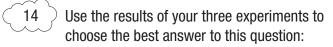
	STEPS	Lead Air Traffic Controller	Pilot	Secondary Air Traffic Controller	NASA Scientist
1 Ta	ake Your Position	Give the command: "Take your positions."	Stand at the Pilot mark on your jet route. Put one foot on each side of your route.	Go to your position.	Take your measuring tape to your jet route. Stand a few feet ahead of your pilot.
2 Ge	et Ready to Start	Give the command: "Ready."	Practice stepping down your route.		
3 st	art the Experiment	Start your stopwatch. Count seconds: "1", "2",	Take your first step on "1". On each count, take a step to the next mark.	Wait for the first pilot to reach the point where the routes meet.	Move ahead of the pilot.
4 st	op the Experiment	When you hear "Halt", stop counting seconds.	When you hear "Halt", stop where you are.	When the first pilot arrives, say "Halt". Record the seconds.	After your hear "Halt", measure and record the distance between pilots.



Record the data

~ ~	7	
12)	Record the Halt Time measured by the Secondary Controller.
		necold the flatt fille measured by the Secondary Controller.
 A .	/	





What is the separation distance where the routes meet?





2



3

DO THE CALCULATIONS—Count Feet and Seconds





Your Task: Calculate if two planes flying on merging routes will meet where the routes intersect.

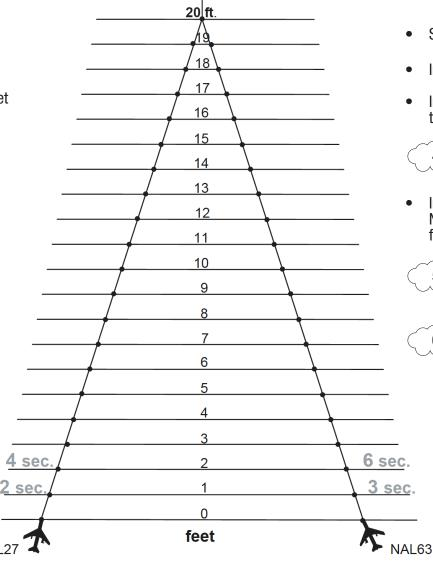


Count feet and seconds along the jet route.

Flight WAL27

- Starts where its route begins (at 0 feet).
- In 1 second, it moves ½ foot.
- In 2 seconds, it moves 1 foot—from 0 feet to 1 feet.
- On the WAL27 jet route, find the 1-foot mark and trace "2 sec."
- In the next 2 seconds (4 seconds total),
 WAL27 moves another foot—from 1 feet to 2 feet.
- On the WAL27 jet route, find the 2-foot mark and trace "4 sec."
- 3 Keep going on the WAL27 jet route, one foot at a time, until you reach the point where the routes meet.

At each foot-mark, write the total number of seconds to reach that mark.



Flight NAL63

- Starts where its route begins (at 0 feet)
- In 1 second, it moves 1/3 foot.
- In 3 seconds, it moves 1 foot—from 0 feet to 1 foot.
- On the NAL63 jet route, find the 1-foot mark and trace "3 sec."
- In the next 3 seconds (6 seconds total), NAL63 moves another foot—from 1 foot to 2 feet.
- On the NAL63 jet route, find the 2-foot mark and trace "6 sec."
 - Keep going on the NAL63 jet route, one foot at a time, until you reach the point where the routes meet.

At each foot-mark, write the total number of seconds to reach that mark.

Investigator:	
mirootigator.	

DO THE CALCULATIONS—Count Feet and Seconds



7	How many seconds did it take each plane to arrive at the point where the routes intersect?	WAL27 seconds	NAL63 seconds
8	Did the planes meet at the point where the two routes intersect?	Yes No	
9	If No, which plane arrived first? WAL27 NAL63		
(10)	How many seconds did it take this plane to travel to the point whe	re the two routes intersect?	seconds
(11)	At that time, how far away was the other airplane? (Hint: At that time, how many feet had the second plane traveled?	feet How many feet was it from the ir	ntersection?)
12	If you think two planes will meet, what would you tell the air traffic	c controller to do to avoid a collis	ion?
13	You moved along each jet route, one foot at a time, to find the num you think of a faster way to find the number of seconds? If so, des	•	e to travel to the point where the routes meet. Can

Smart Skies™ End of Worksheet





Your Task: Calculate if two planes flying on merging routes will meet where the routes intersect.



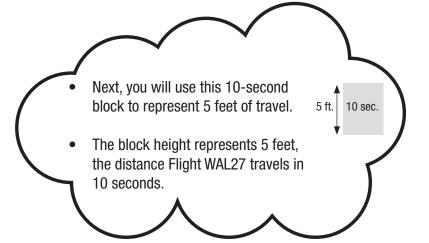
Use blocks to picture feet and seconds.

(1) 1

In this table, fill in the distance Flight WAL27 will travel in 10 seconds.

The speed of Flight WAL27 is 1/2 foot per second.

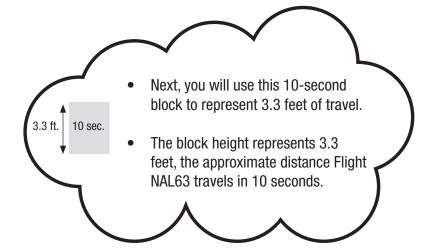
Flight WAL27 takes	1 second	2 seconds	10 seconds
to travel	1/2 foot	1 foot	feet



2 In this table, fill in the distance Flight NAL63 will travel in 10 seconds.

The speed of Flight NAL63 is 1/3 foot per second.

Flight NAL63 takes	1 second	2 seconds	10 seconds
to travel	1/3 foot	1 foot	feet



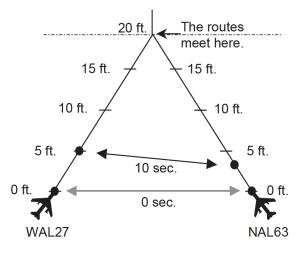


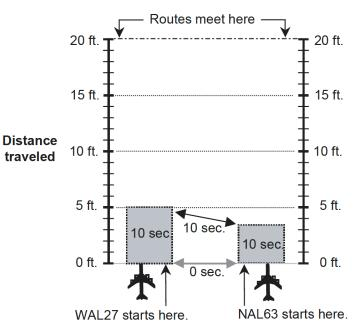


Follow along with this example of how to plot points and stack blocks.

Flight WAL27

- Starts where the route begins (at 0-feet).
- In 10 seconds, it moves 5 feet.
- Now it is 5 feet along its route.
- Circle the 5-foot point on the WAL27 jet route.
- Trace the 10-second block for WAL 27.





Flight NAL63

- Starts where its route begins (at 0 feet)
- In 10 seconds, it moves approximately 3.3 feet.
- Now it is 3.3 feet along it route.
- Circle the 3.3-foot point on the NAL63 jet route.
- $\overbrace{6}$ Trace the 10-second block for NAL63.

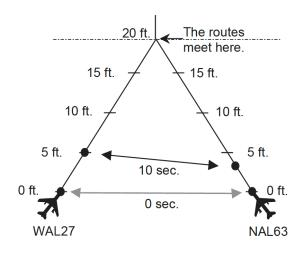


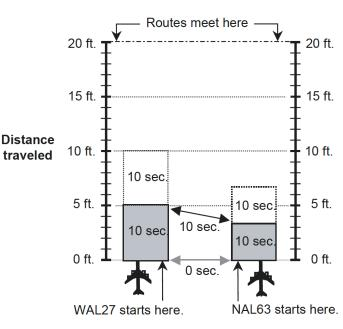


Now it's your turn to draw and connect.

Flight WAL27 and Flight NAL63

- 7 On the route, draw a dot to show the position of WAL27 after 20 seconds.
- Trace the block on the graph below that shows the position of WAL27 after 20 seconds.
- On the route, draw a dot to show the position of NAL63 after 20 seconds.
- Trace the block on the graph that shows the position of NAL63 after 20 seconds.
- Connect your dots with a line marked "20 sec."
- Connect your blocks with a line marked "20 sec."





Now draw and connect at 30 seconds.

- $\overbrace{13}$ Draw dots and blocks at 30 seconds.
- Connect the dots and connect blocks at 30 seconds

Keep going...

Keep going until the first plane reaches the point where the routes meet.

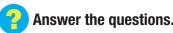
Be sure to connect your dots and connect your blocks.





Investigator:	
mrootigator.	





	Allowof the questions.	
16	Did the planes meet at the point where the two routes intersect? Yes No	
17	If No, which plane arrived first? WAL27 NAL63	
(18)	How many seconds did it take this plane to travel to the point where the two routes intersect?	
19	At that time, how far away was the other airplane? (Hint: At that time, how many feet had the second plane traveled? How many feet was it from the intersection?)	
20	If you think two planes will meet, what would you tell the air traffic controller to do to avoid a collision?	



DO THE CALCULATIONS—Plot Points on Lines





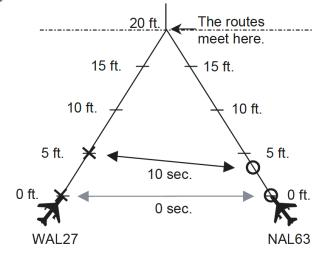
Your Task: Calculate if two planes flying on merging routes will meet where the routes intersect.

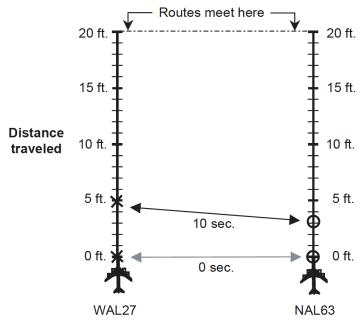


Follow along with this example of how to plot points.

Flight WAL27

- Starts where its route begins (at 0 feet).
- In 10 seconds, it moves 5 feet.
- Now it is 5 feet along its route.
- Circle the **X** at the 5-foot point on the WAL27 jet route.
- Circle the **X** at the 5-foot point on the WAL27 line graph.





Flight NAL63

- Starts where its route begins (at 0 feet).
- In 10 seconds, it moves approximately 3.3 feet.
- Now it is 3.3 feet along its route.
- Circle the **0** at the 3.3-foot point on the NAL63 jet route.
- Circle the **0** at the 3.3-foot point on the NAL63 line graph.



DO THE CALCULATIONS-Plot Points on Lines

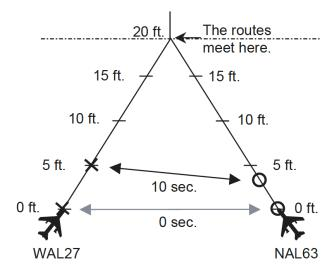


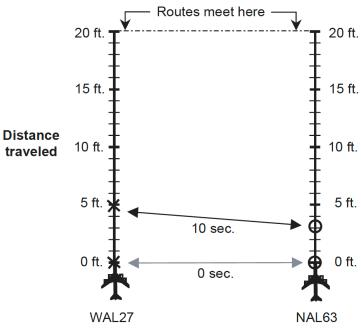


Now it's your turn to draw and connect.

Flight WAL27 and Flight NAL63

- On the route, draw an **X** to show the position of WAL27 after 20 seconds
- On the line graph, draw an **X** to show the position of WAL27 after 20 seconds
- 7 On the route, draw an **0** to show the position of NAL63 after 20 seconds
- On the line graph, draw an **0** to show the position of NAL63 after 20 seconds
- 9 On the routes, connect your **X** and **0** with a line marked "20 sec".
- On the line graph, connect your **X** and **0** with a line marked "20 sec".





Now draw and connect at 30 seconds.

- On the routes, draw, connect, and label an **X** and an **0** at 30 seconds.
- On the graph, draw, connect, and label an **X** and an **0** at 30 seconds.

Keep going...

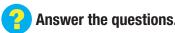
Keep going until each plane reaches the point where the routes meet.

Be sure to connect an **X** and an **0** on the route and on the graph.

Investigator:	
mivootigator.	

DO THE CALCULATIONS-Plot Points on Lines





		Allswer the questions.	
14	Did the planes meet at the point where the two routes Yes No	s intersect?	
15	If No, which plane arrived first? WAL27	NAL63	
16	How many seconds did it take this plane to travel to the point where the two routes intersect?	seconds	
17	At that time, how far away was the other airplane? (Hint: At that time, how many feet had the second plane traveled? How many feet was it from the intersection?)	feet	
18	If you think two planes will meet, what would you tell	the air traffic controller to do to avoid a collision?	

End of Worksheet	
	O





Your Task: Calculate if two planes flying on merging routes will meet where the routes intersect.



Follow along with this example of how to plot points.

10 sec.

0 sec.

The routes meet here.

10 ft.

5 ft.

🝋 0 ft.

15 ft.

20 ft.

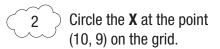
15 ft.

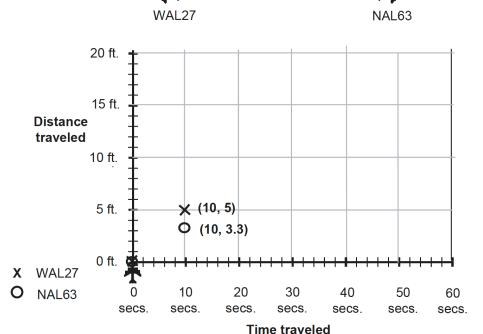
10 ft.

5 ft.

Flight WAL27

- Starts where the route begins (at 0 feet).
- In 10 seconds, it moves 5 feet.
- Now it is 5 feet along its route.
- Circle the **X** at the 5-foot point on the WAL27 jet route.





Flight NAL63

- Starts where its route begins (at 0 feet).
- In 10 seconds, it moves approximately 3.3 feet.
- Now it is 3.3 feet along its route.
- Circle the **0** at the 3.3-foot point on the NAL63 jet route.
- Circle the **0** at the point (10, 3.3) on the grid.

DO THE CALCULATIONS-Plot Points on a Grid

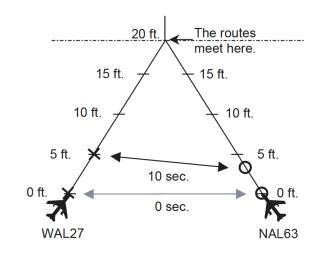


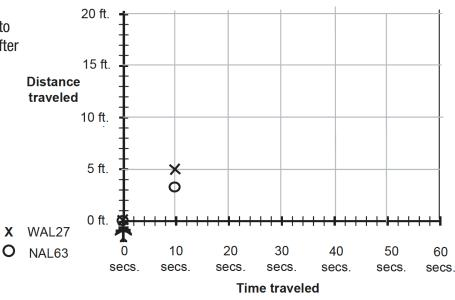


Now it's your turn to plot points.

Flight WAL27 and Flight NAL63

- On the route, draw an **X** to show the position of WAL27 after 20 seconds
- On the line graph, draw an **X** to show the position of WAL27 after 20 seconds
- 7 On the route, draw an **0** to show the position of NAL63 after 20 seconds
- On the line graph, draw an **0** to show the position of NAL63 after 20 seconds
- On the routes, connect your **X** and **0** with a line marked "20 sec".





Now draw and connect at 30 seconds.

- On the routes, draw, connect, and label an **X** and an **0** at 30 seconds.
- On the grid, draw an **X** and an **O** at 30 seconds.

Keep going...

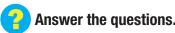
Keep going until each plane reaches the point where the routes meet.



Investigator:	
mrootigator.	

DO THE CALCULATIONS-Plot Points on a Grid





		Allow	er the questions.	
(13)	Did the planes meet at the point where the two route	es intersect?		
	Yes No			
14	If No, which plane arrived first? WAL27	NAL63		
15	How many seconds did it take this plane to travel to the point where the two routes intersect?		seconds	WAL27 ???
16	At that time, how far away was the other airplane? (Hint: At that time, how many feet had the second plane traveled? How many feet was it from the intersection?)		feet	
(17)	If you think two planes will meet, what would you tel	ll the air traffic co	ntroller to do to avoid a collision?	



Investigator:	
iiivootigatoi.	

DO THE CALCULATIONS-Use a Formula





Your Task: Calculate if two planes flying on merging routes will meet where the routes intersect.



Find a pattern.

- The speed of Flight WAL27 is 0.5 feet per second.
- Use multiplication to fill in this table.

In this many seconds	Each plane travels this many feet
1	0.5 feet/second x 1 second = 0.5 feet
2	0.5 feet/second x 2 second = 1.0 feet
3	0.5 feet/second x 3 second = 1.5 feet
4	feet/second x second = feet
5	feet/second x second = feet
6	feet/second x second = feet

2	How could you use multiplication to find the distance Flight WAL27 travels in 14 seconds?

- The pattern in the table suggests this rule:
 "To find the distance traveled, multiply the speed by the time traveled."
- In math and science, we often say "rate" instead of "speed."
- So we can write a rule like this:

 $distance = rate \times time$

- This relationship is call the Distance-Rate-Time Formula.
- We often write it like this:

Distance-Rate-Time Formula		
d = r • t		

3	ose the formula to answer this question	л.	
	How many feet does each Flight		fee
	WAI 27 travel in 20 seconds?		

- The speed of Flight NAL63 is 1/3 foot per second.
- Use the formula to answer this question:

 How many feet does Flight

NAL63 travel in 20 seconds?

	feet

DO THE CALCULATIONS-Use a Formula





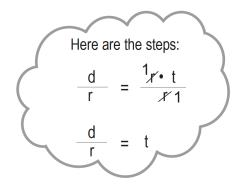
Distance-Rate-Time Formula

$$d = r \cdot t$$

If we divide both sides of the equation by r...

...then, we get a formula for time traveled.

$$t = \frac{d}{r}$$



Use this formula to find the number of seconds for WAL27 to travel 16 feet to the point where the routes meet.

$$t = \frac{20 \text{ feet}}{0.5 \text{ feet per second}} = \boxed{\text{seconds}}$$

Use the same formula to find the number of seconds for NAL63 to travel 20 feet to the point where the routes meet. (The speed of Flight NAL63 is 1/3 foot per second.)



7 Will the planes meet at the point where the two routes intersect?

'es	No	

- 8 If No, which plane will arrive first? WAL27 NAL63
- How many seconds will it take this plane to travel to the point where the two routes intersect?
- At that time, how far away is the other airplane? (Hint: At that time, how many feet has the second plane traveled? How many feet is it from the intersection?)
- If you think two planes will meet, what would you tell the air traffic controller to do to avoid a collision?

End of Worksheet



DO THE CALCULATIONS—Graph Linear Equations





Your Task: Calculate if two planes flying on merging routes will meet where the routes intersect.



Find an equation that describes the distance traveled by each plane.

Flight WAL27

We can use the Distance-Rate-Time formula

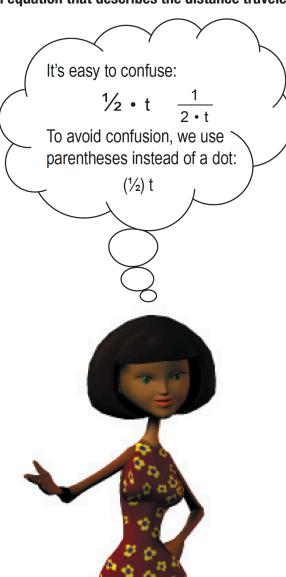
$$d = r \cdot t$$

to find d, the distance in feet WAL27 travels in t seconds.

• The WAL27 rate is 1/2 foot per second.

So...

$$d = (\frac{1}{2}) t$$



Flight NAL63

We can use the Distance-Rate-Time formula

$$d = r \cdot t$$

to find d, the distance in feet NAL63 travels in t seconds.

• The NAL63 rate is 1/3 feet per second. So...

$$d = (\frac{1}{3}) t$$

DO THE CALCULATIONS-Graph Linear Equations






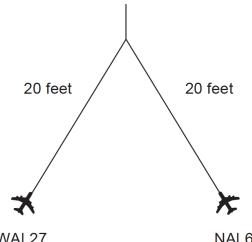
Fill in the table for WAL27.

 $d = (\frac{1}{2}) t$

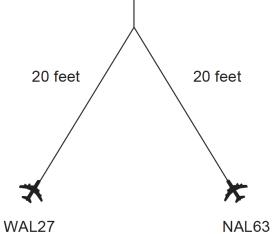
t seconds	d feet
0	
10	
20	
30	
40	

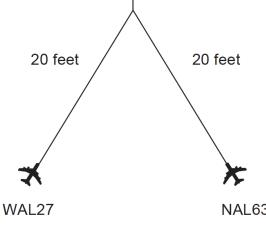


Use a solid line to connect the points.



Fill in each table.





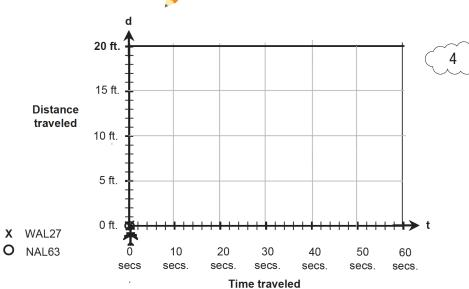
Graph each line.



Fill in the table for NAL63.

$$d = (\frac{1}{3}) t$$

t seconds	d feet
0	
10	
20	
30	
40	



Use an **0** to graph each point in the NAL63 table.

Use a dotted line to connect the points.

Investigator:	
mrootigator.	

DO THE CALCULATIONS—Graph Linear Equations



Answer the questions.

WAL27	NAL63		
seconds	seconds		
Will the planes meet at the	point where the two routes intersect?	(11)	Write the number that is the slope of the solid line representing WAL27.
If NO, which plane will arriv	re first?	12	Write the number that is the slope of the dotted line representing NAL63.
WAL27	NAL63	13	What information does the slope of the line tell you about each plane?
How many seconds will it to the point where the two			
seconds			
At that time, how far away (Hint: At that time, how man How many feet is it from the	ny feet has the second plane traveled?		
feet			

Smart Skies™

Investigator:		ANALYZE YOUR RESULTS
	Vour Tack: Analyze and explain your results	Then apply what you learned





Your Task: Analyze and explain your results. Then apply what you learned to another problem.



Compare your math results with your experimental data.

Lles your synariments	al data and math regults to fill	Lin thin table:		llaa vaur avaarimaata	I data and math recul	Ita ta fill in this table:	
) Ose your experiments	al data and math results to fill	· ·	5	Use your experimenta			
	Experiment Mat	thematics			Experiment	Mathematics	
Did the planes meet where the routes meet? (Yes or No)				Separation distance (feet) where the routes meet.			
2 Do your experimental and your math results match?		1? (6 Do your experimental and your math results match?				
Yes No			Yes No				
If No, why do you think they don't match?			7 If No, why do you think they don't match?				
Which is correct? Why?			Which is correct? Why?				
			-				

Investigator:	
mivootigator.	

ANALYZE YOUR RESULTS





Compare the speeds and compare the distances.

			, tulioooi		
9 Are the planes' speeds the same or different?	Same		Different		
Are the planes' starting distances the same or different?	Same		Different		
Did the planes meet where the routes meet?	Yes		No		
Con	nsider the genera	al problen	1.		
different routes.	ying at different spe The planes start a e point where the ro	t the same			
The two planes will reach the point where the routes meet at:		13	The the differen	nce in separation dista	ance will be:
			the same.	twice as great.	half as great.
the same time. different times.			Why?		





Investigator:	EXTENSIO
gatori	LAILITOIO





Your Task: Will the two planes violate the separation standard where the routes meet?



For safety reasons, the planes must be separated by at least 5 feet at the point where the routes meet.



- Based upon your calculation, what is the difference in the planes' final positions? (That is, what is the planes' separation distance where the routes meet?)
- 2 Does this distance satisfy the separation requirement?

Yes No

If No, what would you tell the air traffic controller to do to meet the separation requirement?



End of Worksheet